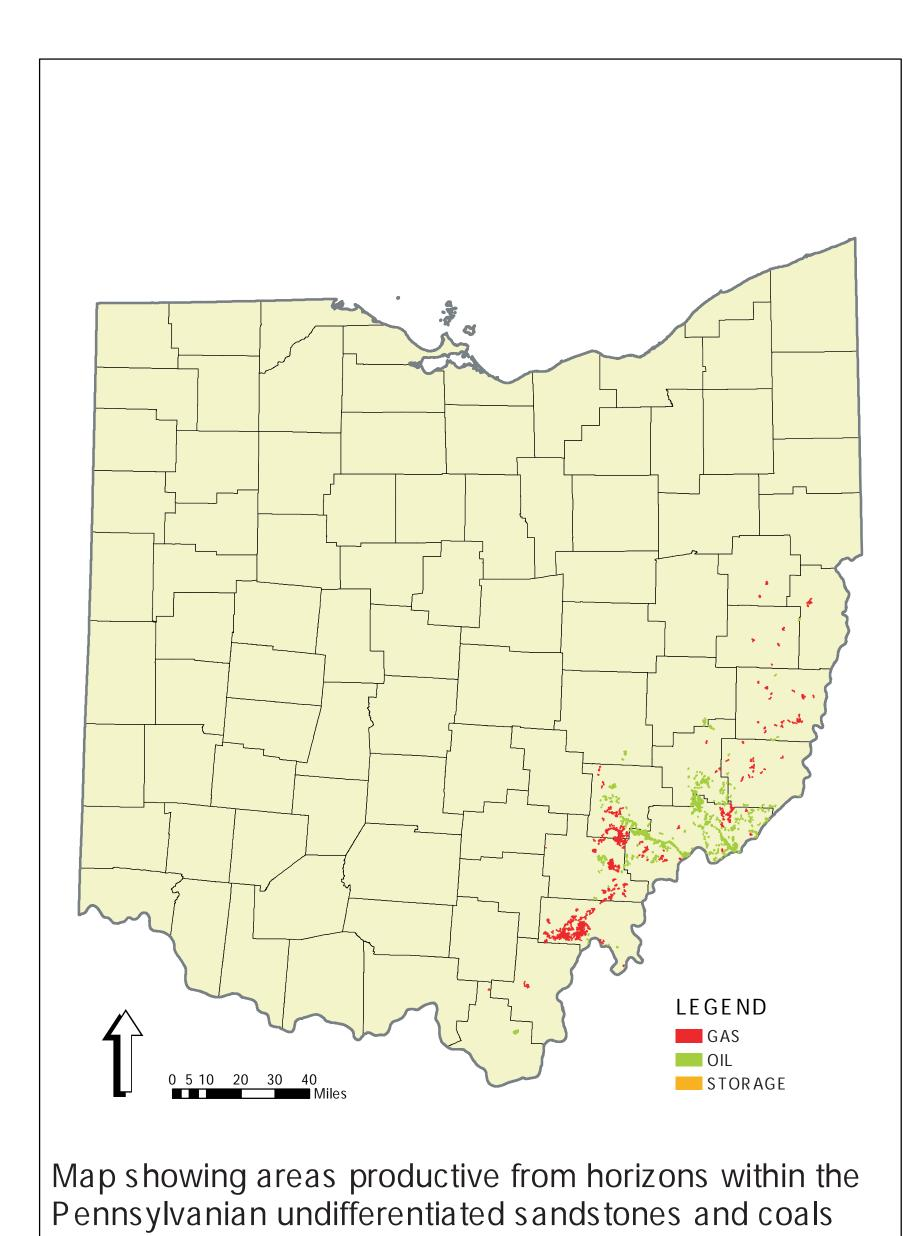
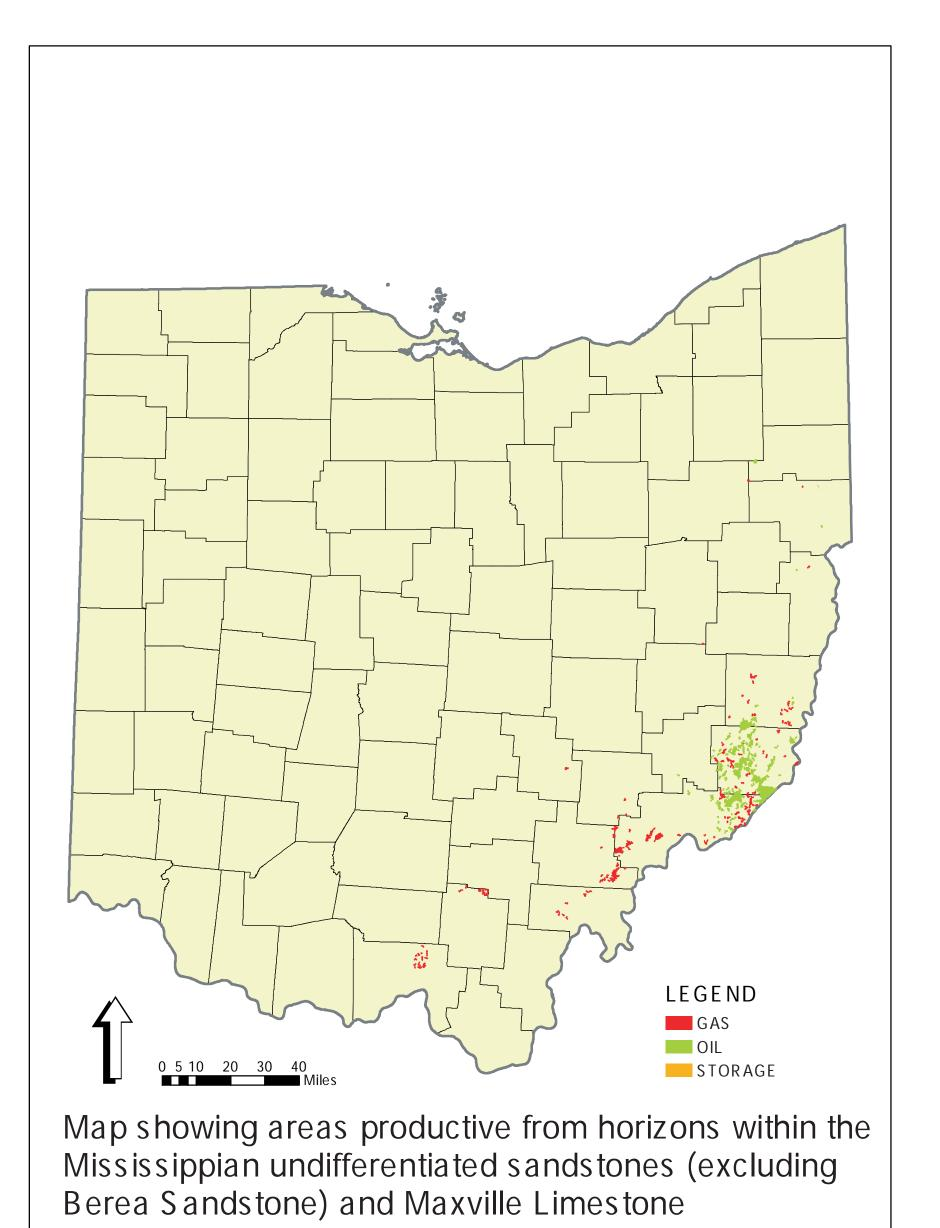
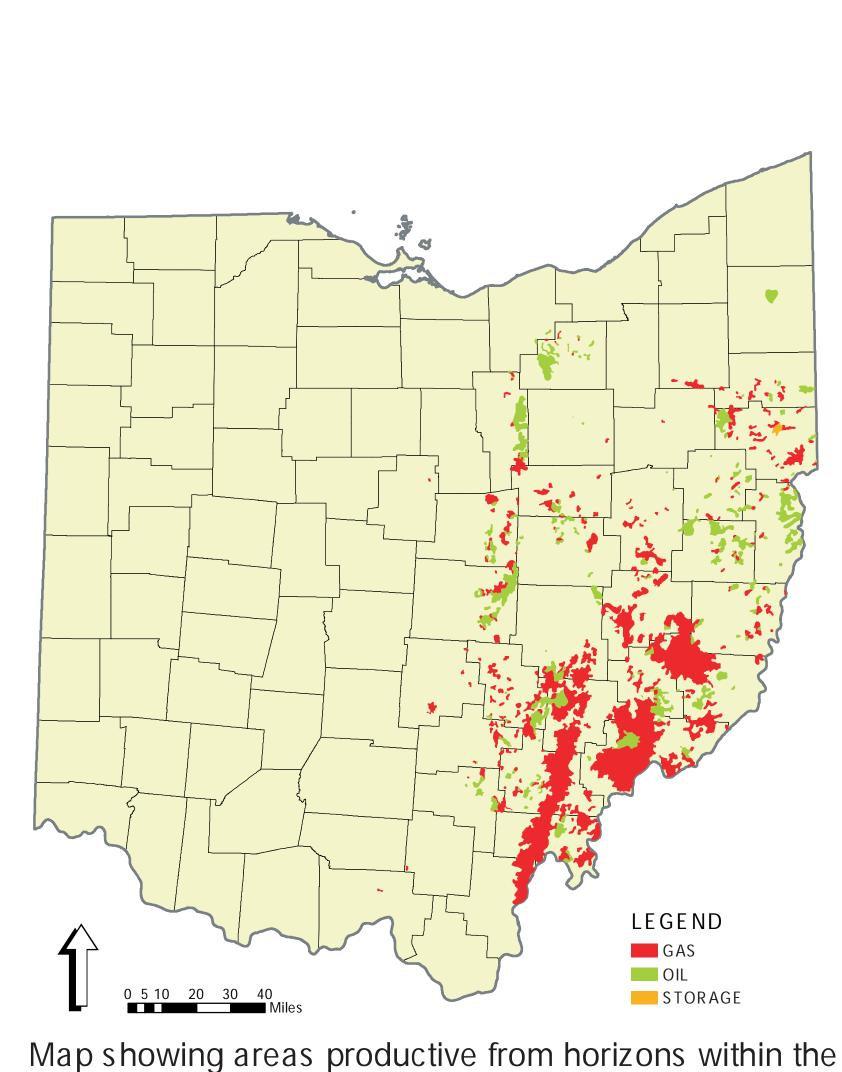
## OHIO OIL AND GAS FIELDS ARE SUBDIVIDED INTO 8 STRATIGRAPHIC INTERVALS







Map showing areas productive from horizons within the Mississippian Berea and Cussewago Sandstones

