SurfSeis[©]

Surface Wave Processing Software

for use with Microsoft® Windows™

SurfSeis[©] software was developed as a product of our research at the Kansas Geological Survey (KGS). It was written to process both active and passive seismic data to obtain shear-wave velocity (**Vs**) models, using the multichannel analysis of surface waves (**MASW**) method, which was also originally conceived and developed at the KGS.

Surface waves have historically been the bane of near-surface reflection seismologists. With the development of MASW has come a global explosion in research and use of the MASW method for application to engineering, groundwater, and environmental problems. Our fifth generation ($SurfSeis^{\circ}$ 5.0 – 5.3) provides industry-leading features and capabilities.

lette and Passive Masiv

Dispersion Curve Imaging

- Phase-shift method
- Advanced
- HRLRT

Inversion of the surface waves for Vs

- Fundamental mode
- Higher modes
- 2-D Vs Imaging

SurfSeis[©] Capabilities

Research Tools

- Multi-mode Monte-Carlo (a.k.a. "effective/apparent" mode) Inversion
 - Maximum-energy multi-mode models
- Modeling
- Dispersion-curve estimations from layer models (check if Vp matters)
- Comparison of calculated dispersioncurve values to dispersion-curve images ("effective/apparent" mode)

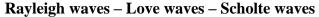
Seismic Data General Processing

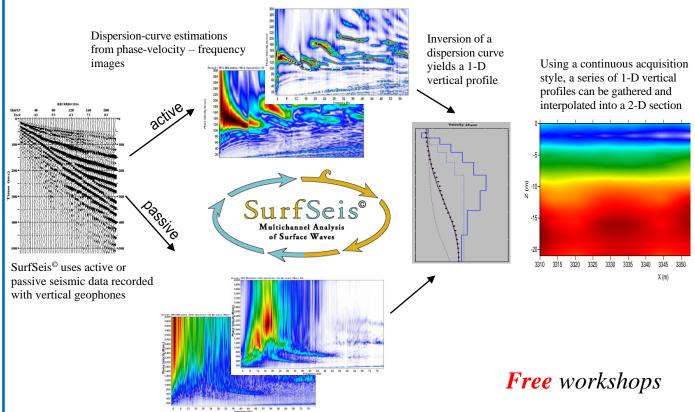
- Bandpass filter
- Fk filter

- Mute
- AGC
- Trace-by-trace frequency spectra

Seismic Data Utilities

- Data conversion
 - SEG2 to KGS
 - SEGY to KGS
 - KGS to SEGY
- Geometry assignment
- Extract/resample records/traces
- Roll-along from a fixed spread
- · Assemble walkaway records into one
- Seismic data display (b/w and color)





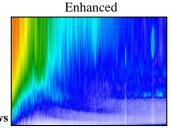
SurfSeis[©] 5

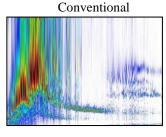
Enhanced passive data dispersion-curve imaging

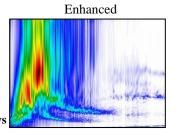
(Introduced in SurfSeis 4.0)

HRLRT applied to passive data (New with SurfSeis 5.2)


Conventional

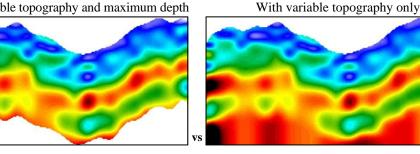






Initial models and final 2-D results displayed with or without variable topography and maximum-depth inversion (New with SurfSeis 5.0)





Rayleigh-Lovewaves Scholte-



HRLRT Multi-mode inversion

New to SurfSeis[©] 5

- 2-D initial model and final results displayed with or without varying topography or maximum depth.
- Maximum-depth inversion based on each dispersion-curve data set.
- Love-wave modeling and inversion (optional, new in v5.1).
- HRLRT's better (sharper) dispersion-curve imaging and mode separation (and interpretation), can be useful with multi-mode inversion (accessible since v.3.0); it is now available for use with passive data and works jointly with enhanced passive imaging (optional in v5.2).
- Display data in Standard Penetration Test (SPT) N-values instead of Vs.
- Scholte-wave (i.e., underwater MASW) modeling and inversion.
- Expanded modeling and random inversion on dispersion-curve images (a.k.a., "effective/apparent" mode).
- Display old 2-D results with elevations and other improvements.





expected release – March 2017

Check for free workshops, publications, and new exciting features at our web site

SurfSeis[©] 5.0 – SurfSeis[©] 5.3

Released March 2016

Contact us for pricing and visit our webpage for more information (email and web address below). Upgrade pricing available with current serial number.



Kansas Geological Survey 1930 Constant Avenue Lawrence, Kansas 66047-3726 USA Ph. (785) 864-3965 / Fax (785) 864-7728

SurfSeis Office (785) 864-2176

E-mail: SurfSeis@ku.edu

When you ask for a quote, pleases tell us which version suits you best-

SurfSeis 5.0 is our standard software (no modules)

SurfSeis 5.1 includes the Love-wave module

SurfSeis 5.2 includes the HRLRT module

SurfSeis 5.3 includes both modules

To read about our successful application of both modules, see Ivanov et al., 2015, at www.kgs.ku.edu/software/surfSeis/publications.html.

^{©2000, 2006, 2010} Kansas Geological Survey, The University of Kansas, all rights reserved.

[®]Registered to Microsoft Corp., Redmond, WA.

TMTrademark registered to Microsoft Corp.