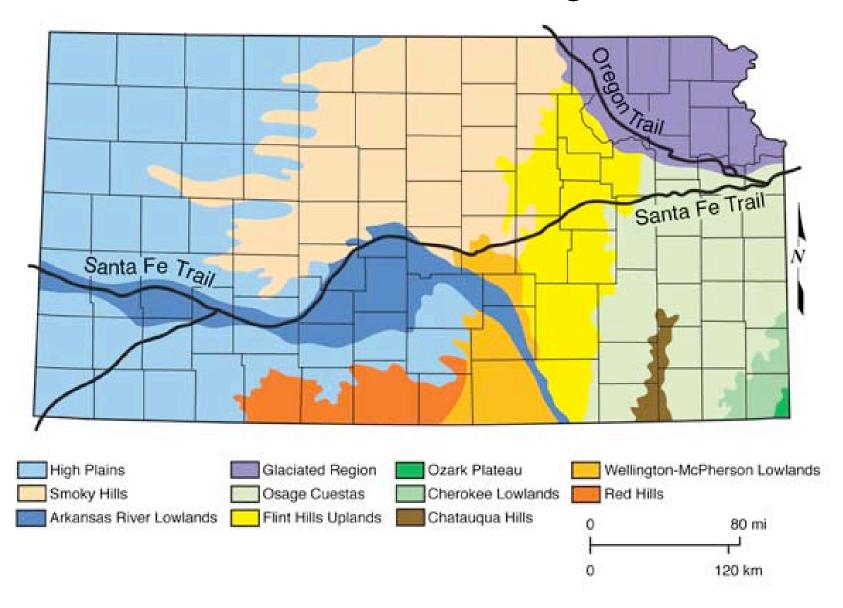
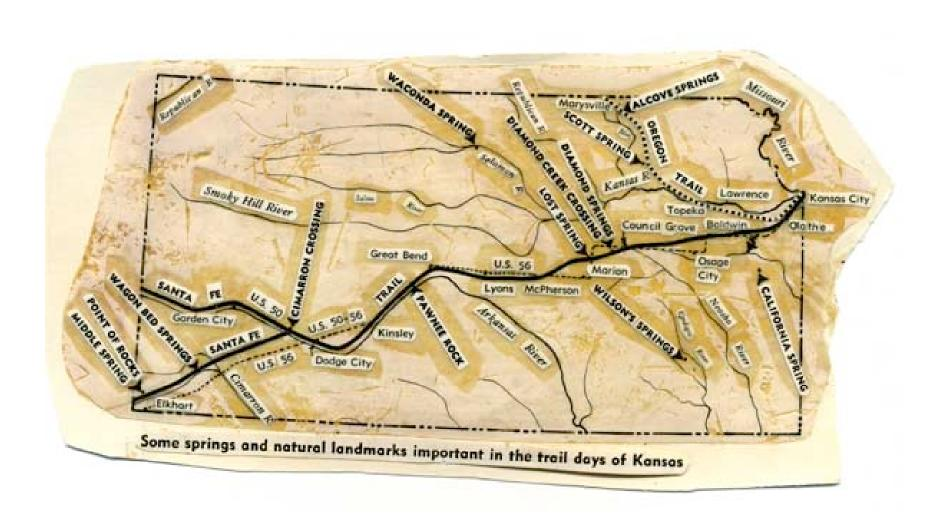


Generalized physiographic map of Kansas with route of Santa Fe and Oregon trails



Overland Trails in Kansas



Westport Landing by W.H. Jackson



Santa Fe Trail East of Baldwin City



Oregon/California Trail crossing Wakarusa River by Henry Learned



Local sandstone & limestone house near Blanton's Crossing



Fall View of Wakarusa and Kaw Valleys from Signal Oak





Blue Mound, from Wells Overlook



Donner Party gravestone (1846)


Alcove Spring



Hole-in-Rock on Tauy Creek, along US-56



Last Chance Store (1857) between Council Grove and New Mexico



Flint Hills spring



"Pawnee Rock" on Santa Fe Trail



Kansas state animal on High Plains



Dry Arkansas riverbed at Dodge City



Migrating Birds at Cheyenne Bottoms



Fort Larned parade ground



Half way between New York and San Francisco on the Santa Fe Trail



Cimarron River near Wagon Bed Springs



Point of Rocks', in Cimarron National Grassland



Point of Rocks, Ogallala Formation



Point of Rocks overlooking Cimarron River



